



Moniercy

Highland

County

Bath

County

Bath County and Highland County are nestled in the Allegheny Mountains of westcentral Virginia. The region is home to about 6,400 people. Bath, formed in 1790 and known for its soothing mineral waters, is recognized as a major resort center. Highland, formed in 1847, is known as "Little Switzerland" because of its pristine mountain beauty. It is also the southernmost commercial maple syrup producing region in the nation. Warm Springs is the County seat of Bath. Monterey, an incorporated town, is the County seat of Highland. The area's landscape offers a picturesque backdrop for any outdoor recreation adventure.

Highland County 2232 SUGAR THRE COUNTRY STORE People

Recreation: Back Creek Recreational Area, Douthat State Park, George Washington and Jefferson National Forests, Highland Wildlife Management Area, Hidden Valley Recreational Area, Lake Moomaw, Route 39 Scenic Byway, Laurel Fork Recreation Area, The Omni Homestead Resort, and Warm Springs Mountain Preserve. The area offers golfing, hiking, bird watching and wildflower trails, fishing, swimming, mountain biking, horseback riding, boating, hunting, skiing, and camping.

Attractions: Bath County Historical Society Museum, Confederate Breastworks, Garth Newel Music Center, Highland Museum & Heritage Center, McDowell Civil War Battlefield, and The Omni Homestead Resort.

## 2021 Facts & Figures Bath County & Highland County

Control Shenandoah Valley Region

Region of Int

# Jobs

# People

## Region

#### Median Household Income, 2019

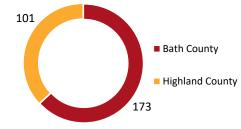
 Bath County
 \$49,738

 Highland County
 \$48,587

#### **Top 3 Employment Sectors**

- Health Care & Social Assistance
- Accommodation and Food Services
- Construction

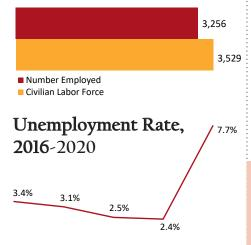
#### Number of Business Establishments: All Industries, 2020



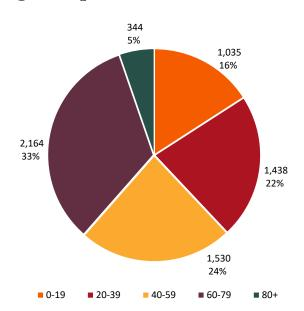
#### Tourism/Travel, 2019

Traveler Spending	Travel Generated Employment
\$316,525,524	1,952


#### Labor Force, 2020



#### Age of Population, 2019



#### Population Change, 2010-2020



#### Highest Level Education Attainment, 2019

Locality	High School	Some College/2 Year Degree	Bachelor's or Higher
Bath County	42.9%	31.5%	15.9%
Highland County	38.7%	27.3%	22.5%

### Public Schools, 2019-2020

K-12 Student Enrollment	744
Total Graduates & Completers	45
Percent Continuing Education	71.1%

#### **Central Shenandoah Planning District Commission** www.cspdc.org (540) 885-5174

Staunton VA 24401

## CSPDC Central Sherandach Planing Detrict Commetation

6,441

### Median Home Value, 2019

Bath County	\$165,300
Highland County	\$173,900

Total Housing Units, 2020

5,026

Number of Households, 2019

2,879

#### Transportation

- Road: U.S. Routes 250 and 220
- Rail: CSX Transportation and Buckingham Branch
- Air: Ingalls Field and Shenandoah Valley Regional Airport
- Port: Virginia Inland Port (125 miles northeast)

Bath Community Hospital & Highland Medical Center provide healthcare services

1 All-Seasons Resort 15 Maple Sugar Farms 2,896 Sheep 1 Stoplight

#### Local Government

www.bathcountyva.org www.highlandcova.org

#### Data Sources:

Weldon Cooper Center, United States Bureau of Labor Statistics, United States Census Bureau, United States Department of Agriculture, Virginia Department of Education, Virginia Employment Commission, & Virginia Tourism Corporation.