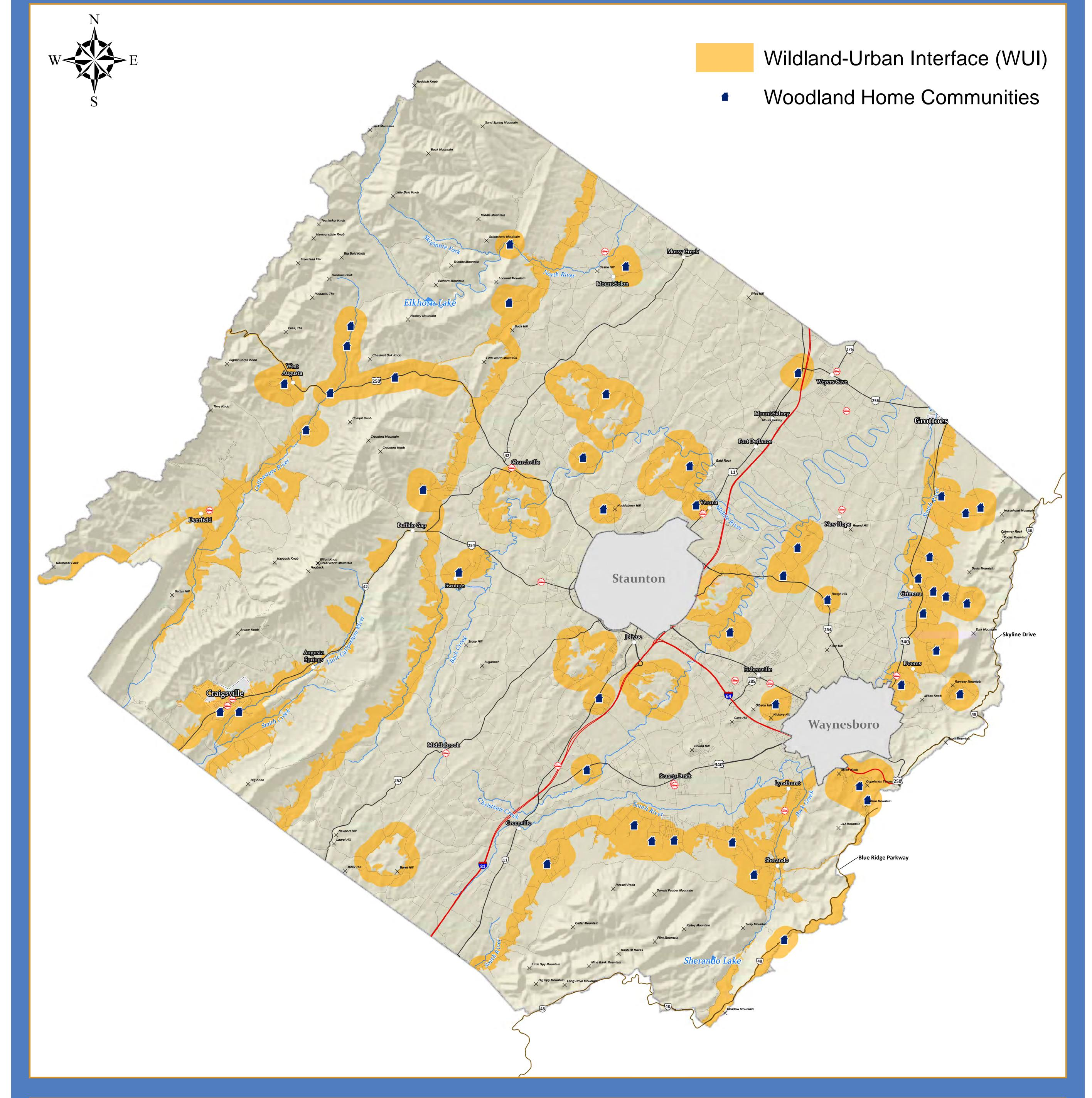

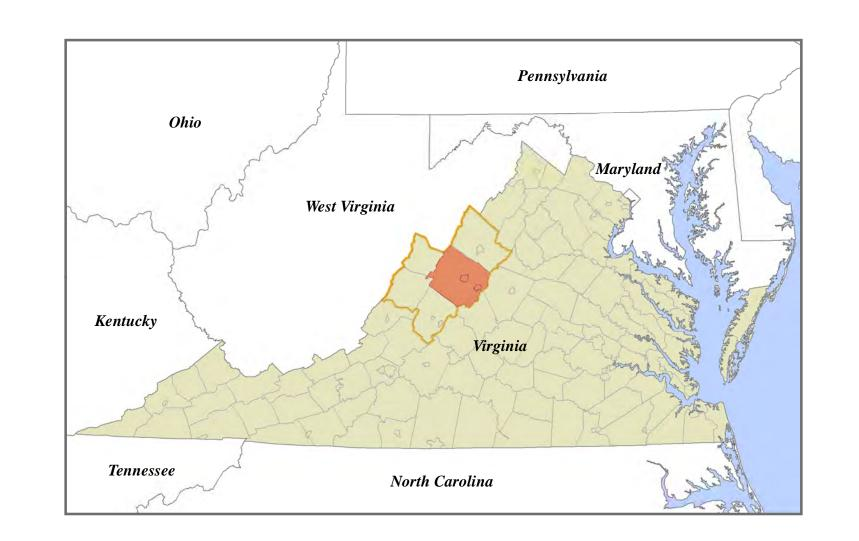
Augusta County Community Wildfire Protection Plan (CWPP) Wildland-Urban Interface (WUI)







0	Places —	Interstate
×	Peaks —	— US / State Highway
\bigcirc	Fire Dept/Station	— Secondary Road
	Cities / Towns	— Hydrography





This map was prepared and produced at the Central Shenandoah Planning District Commission and is to be used for planning purposes only. Map information is believed to be accurate however accuracy is not guaranteed.

